General Plan Study Session



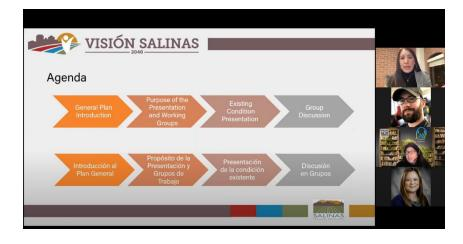
Jonathan Moore, Senior Planner September 13, 2022



Visión Salinas Community Engagement – 2022



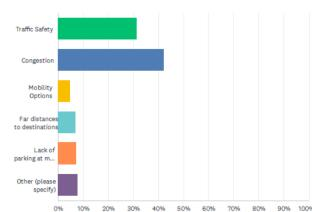




Salinas General Plan Transportation Survey

Q2 What is your biggest transportation challenge?

Answered: 377 Skipped: 2



Topics

- Existing conditions
- Climate action
- Community design
- Housing
- Land use
- Economic development
- Transportation
- Water
- Environmental justice

Sustainable Agricultural Land Conservation Grant Farmworker Engagement



			٠	٠		٠		
		•			٠			
				•			6	
		•			•			





Tool Kit Topics

- Housing
- Environmental Justice
- Public Safety

CCA Engagement

- Recruited 10 Visión Salinas ambassadors
- Field visits

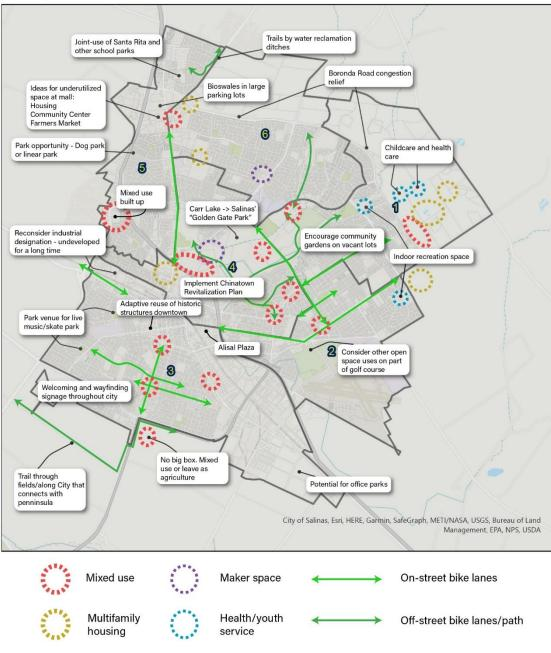
.

- Outreach at resource fairs & radio interview
- Close to **500** farmworkers already reached!

Future activities

- Focus groups
- Pop-up activities
- Tool Kit
- Support meeting turnout

Draft Land Use Workshops Feedback Map



Draft Place Type Basis

Family-friendly entertainment – mini-golf or go-



More housing and mixed-use development




Additional park and recreation space

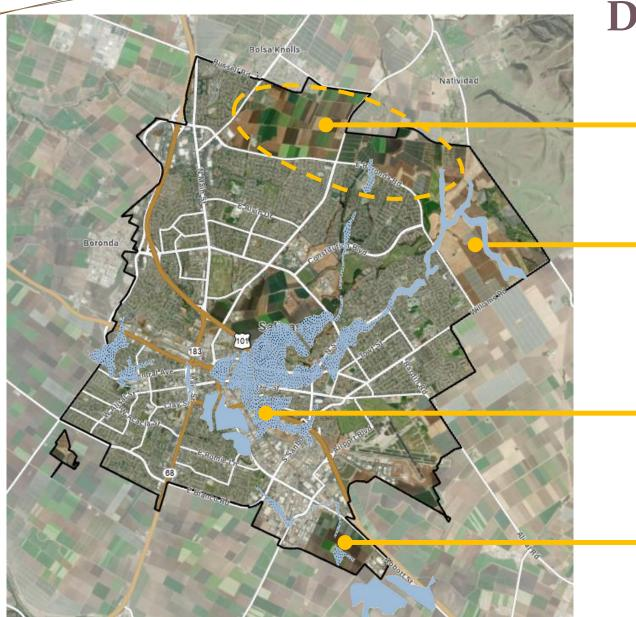
Space for new and growing businesses











Development limitations

Adopted plans but ongoing litigation

No adopted specific plan

Largest undeveloped areas in the center face flood risks

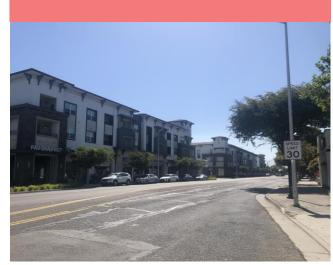
Ag-Industrial Specific Plan

What do place types achieve?

• Focus on building form and placemaking



Mixed Use Village



Mixed Use Corridor



Neighborhood Center

What do place types achieve?


• Include more housing and mixed-use options than in the current General Plan



Traditional Neighborhood




Blended Residential Neighborhood



Multifamily Neighborhood

What do place types achieve?

• Identify different types of allowed land use activities



Heavy Industry and Production



Emerging Industry

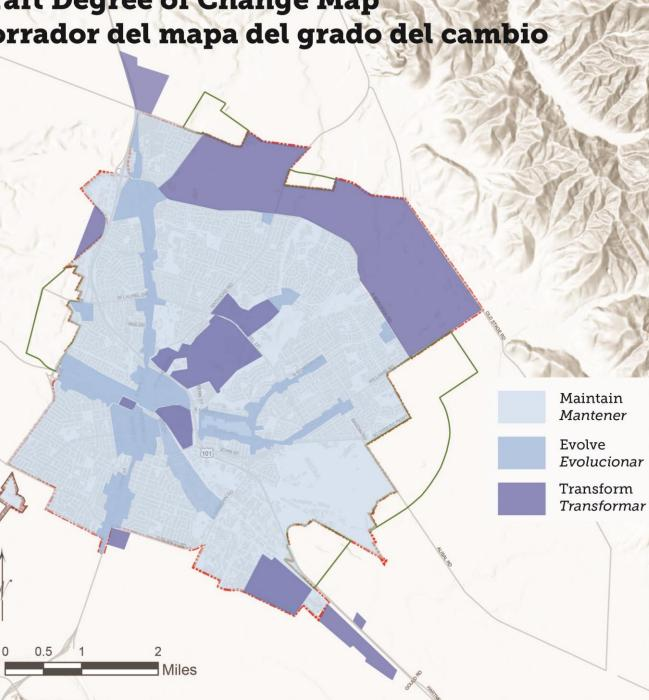
Civic and Institutional

Draft Degree of Change Map Borrador del mapa del grado del cambio

Where could we see development in the next 20 years?

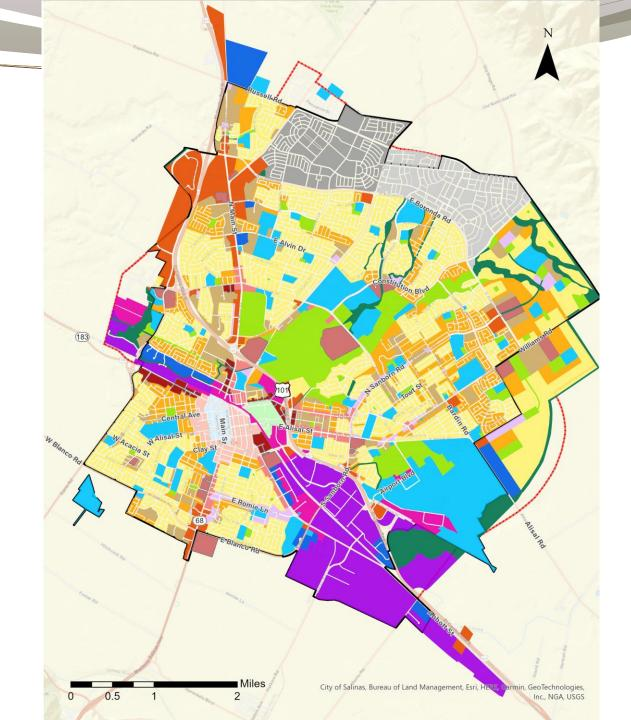


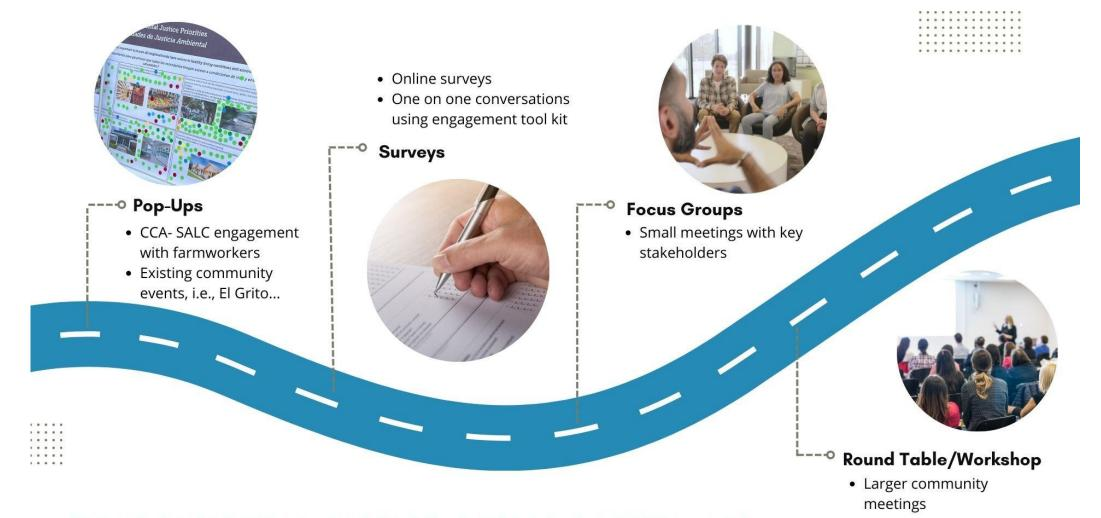




Draft Place Types

 Detailed descriptions of draft Place Types and interactive map available on visiónsalinas.org – <u>Place Type Tool</u>






ENVIRONMENTAL JUSTICE, PUBLIC SAFETY, AND HOUSING ENGAGEMENT

Housing Element

- New components
 - Affirmatively Furthering Fair Housing
 - Higher scrutiny of Sites and Constraints
 - Increase in Regional Housing Needs Allocation





Questions/Comments